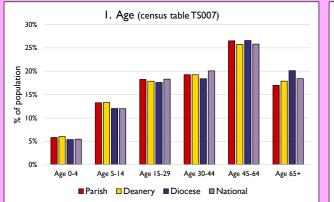
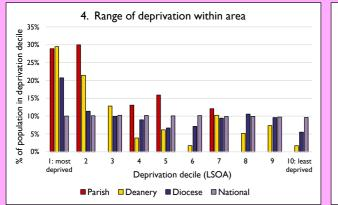
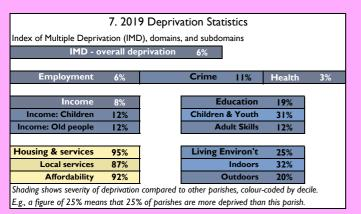
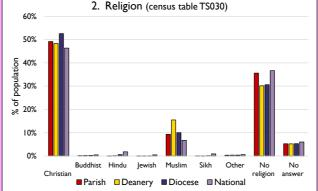
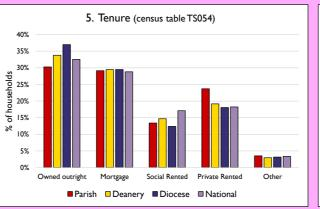
National Census 2021 Dashboard for the Parish of Accrington: St John in the deanery of ACCRINGTON











	Parish	Deanery	Diocese	National
Population	9,603	79,989	1,384,414	56,506,784
Occupied households	4,252	33,327	587,351	23,444,438
Living in households	9,555	79,105	1,355,800	55,542,946
Average household size	2.25	2.37	2.31	2.37
Living in communal estab'ts	48	884	28,614	963,838

Parish, Deanery and Diocese codes

Parish	530007 Accrington St. John with Huncoat St. Augustine
Deanery	53101 ACCRINGTON
Diocese	3 Blackburn

THE CHURCH OF ENGLAND

Notes & definitions

Census and deprivation statistics have been mapped onto parish boundaries, and are therefore approximations.

Census data as shown in figures 1-3,5, & 6 are derived from the National Census 2021 produced by the Office of National Statistics (ONS).

For details from ONS see: https://www.nomisweb.co.uk/sources/census_2021 .

Deprivation statistics are derived from the English Indices of Deprivation 2019, produced by the Ministry of Housing, Communities & Local Government. More details can be found at: https://www.gov.uk/government/statistics/english-indices-of-deprivation-2019 .

Deprivation statistics are published at LSOA level. Figure 4 shows how the population of each area is split across LSOAs, categorised by LSOA deprivation decile. For more detailed parish census and deprivation information, see: https://www.churchofengland.org/about/data-services/resources-publications-and-data#na . For an interactive map showing parish deprivation and census statistics, see: http://arcg.is/1RaS4CS .

100% 90%

Parish deprivation statistics in figure 7 are colour-coded by parish deprivation decile:

<most deprived<="" th=""><th colspan="4"> Medium</th><th colspan="3"> Least deprived></th></most>				Medium				Least deprived>		
Coding	5%	15%	25%	35%	45%	55%	65%	75%	85%	95%

Produced by the Data Services Team, Church House, Great Smith Street, London SWIP 3AZ. Date of production: 27/2/2024. Version 32; index: 10682

Every effort has been made to ensure that data are reliable. We would be grateful to be notified of errors and to receive comments/suggestions: please email statistics.unit@churchofengland.org

	80%					
5	70%					
latio	60%					
ndo	50%					
% of population	40%					
%	30%					
	20%					
	10% 0%					
		Asian	Black	Mixed	White	Other
		Parish	Deanery	Diocese	■ National	
6. Household composition (census table TS003)						

3. Ethnic group (census table TS021)

